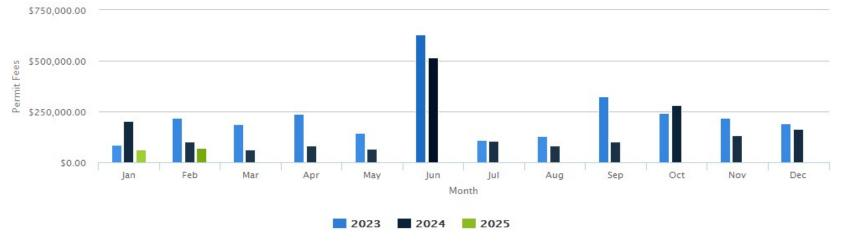
Town of Georgina - Building Report

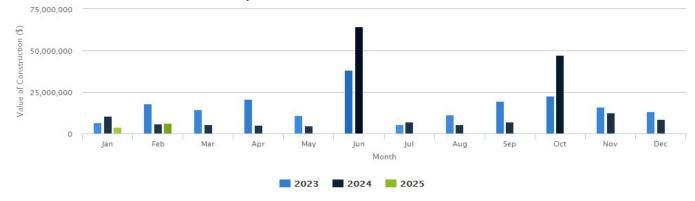
Permit Fees Collected for Issued Permits by Month



| Date | Jan | Feb | Mar | Apr | May | Jun | Jul | Aug | Sep | Oct | Nov | Dec | Total |
|------|--------------|--------------|--------------|--------------|--------------|--------------|--------------|--------------|--------------|--------------|--------------|--------------|----------------|
| 2023 | \$85,210.49 | \$217,197.37 | \$187,955.22 | \$239,911.07 | \$146,260.97 | \$627,493.20 | \$107,897.84 | \$129,894.56 | \$322,375.66 | \$240,801.69 | \$220,617.40 | \$190,716.82 | \$2,716,332.29 |
| 2024 | \$204,815.72 | \$103,276.52 | \$61,907.16 | \$80,826.85 | \$67,412.35 | \$514,833.81 | \$107,378.90 | \$81,673.81 | \$100,126.54 | \$280,542.01 | \$133,376.00 | \$163,019.93 | \$1,899,189.60 |
| 2025 | \$63,097.01 | \$70,824.65 | \$0.00 | \$0.00 | \$0.00 | \$0.00 | \$0.00 | \$0.00 | \$0.00 | \$0.00 | \$0.00 | \$0.00 | \$133,921.66 |

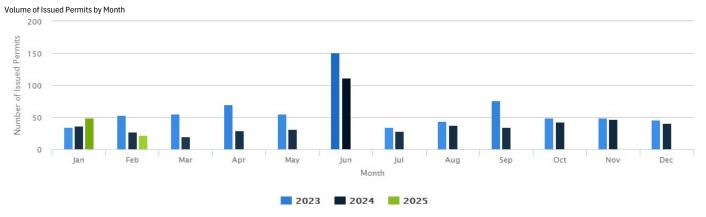
Town of Georgina - Building Report

Construction Value of Issued Permits by Month



| Date | Jan | Feb | Mar | Apr | May | Jun | Jul | Aug | Sep | Oct | Nov | Dec | Total |
|------|-----------------|-----------------|-----------------|-----------------|-----------------|-----------------|----------------|-----------------|-----------------|-----------------|-----------------|-----------------|------------------|
| 2023 | \$6,744,040.00 | \$18,023,500.00 | \$14,573,180.00 | \$20,761,216.00 | \$10,827,658.00 | \$38,448,251.96 | \$5,461,470.00 | \$11,293,502.86 | \$19,602,223.31 | \$22,835,097.55 | \$15,894,440.42 | \$13,124,370.92 | \$197,588,951.02 |
| 2024 | \$10,358,771.95 | \$5,981,608.25 | \$5,354,000.00 | \$4,917,750.00 | \$4,732,241.00 | \$64,566,417.87 | \$7,112,000.00 | \$5,488,085.00 | \$7,110,025.00 | \$47,418,773.75 | \$12,521,573.11 | \$8,709,520.00 | \$184,270,765.93 |
| 2025 | \$4,054,698.00 | \$6,082,375.00 | \$0.00 | \$0.00 | \$0.00 | \$0.00 | \$0.00 | \$0.00 | \$0.00 | \$0.00 | \$0.00 | \$0.00 | \$10,137,073.00 |

Town of Georgina Monthly Report



| Type of Building | 2023 - Jan | | 2023 - Mar | 2023 - Apr | | 2023 - Jun | 2023 | 2023 - Aua | 2023 - Sep | 2023 - Oct | 2023 - Nov | 2023 - Dec | 2024 - Jan | 2024 - Feb | 2024 - Mar | 2024 - Apr | 2024 - Mav | 2024 - Jun | 2024 | 2024 - Aua | 2024 - Sep | 2024 - Oct | 2024 - Nov | 2024 - Dec | 2025 - Jan | 2025 - Feb |
|---|---------------|----|------------------|---------------|----|---------------|------|------------------|------------------|---------------|------------------|------------------|---------------|------------------|------------------|---------------|------------------|---------------|------|------------------|------------------|---------------|------------------|------------------|---------------|------------------|
| ASSEMBLY OCCUPANCY - ALTERATION | 0 | | | 0 | | 0 | 0 | | _ | 1 | 0 | 1 | 0 | _ | 0 | 1 | 0 | 1 | 0 | 2 | _ | 0 | | 1 | 0 | 0 |
| ASSEMBLY OCCUPANCY - NEW & ADDITION | 0 | 0 | 0 | 0 | 0 | 0 | 0 | 1 | 0 | 0 | 1 | 0 | 0 | 0 | 0 | 0 | 0 | 1 | 0 | 0 | 0 | 0 | 0 | 0 | 0 | 0 |
| CHANGE OF USE | 1 | 0 | 3 | 0 | 0 | 0 | 1 | 0 | 0 | 0 | 0 | 0 | 0 | 1 | 0 | 0 | 0 | 1 | 0 | 0 | 0 | 0 | 0 | 0 | 0 | 0 |
| COMMERCIAL OCCUPANCY - ALTERATION | 2 | 1 | 0 | 1 | 3 | 1 | 1 | 0 | 0 | 1 | 0 | 1 | 2 | 0 | 1 | 1 | 0 | 1 | 0 | 0 | 1 | 0 | 0 | 1 | 1 | 0 |
| COMMERCIAL OCCUPANCY - NEW & ADDITION | 0 | 0 | 0 | 0 | 0 | 0 | 0 | 0 | 0 | 1 | 0 | 0 | 0 | 0 | 0 | 0 | 0 | 0 | 0 | 0 | 0 | 0 | 0 | 0 | 0 | 0 |
| DESIGNATED STRUCTURE | 0 | 0 | 0 | 0 | 1 | 1 | 0 | 0 | 0 | 0 | 0 | 0 | 0 | 0 | 0 | 0 | 0 | 1 | 0 | 0 | 0 | 0 | 0 | 0 | 0 | 0 |
| HOUSE - ACCESSORY BUILDING | 3 | 5 | 4 | 4 | 4 | 4 | 2 | 6 | 6 | 4 | 4 | 3 | 1 | 1 | 2 | 3 | 2 | 2 | 2 | 4 | 2 | 6 | 5 | 1 | 0 | 2 |
| HOUSE - ALTERATIONS AND ADDITIONS | 10 | 8 | 5 | 8 | 6 | 11 | 6 | 4 | 10 | 5 | 4 | 4 | 1 | 5 | 5 | 8 | 8 | 9 | 5 | 13 | 6 | 15 | 8 | 10 | 36 | 7 |
| HOUSE - DECK | 0 | 1 | 5 | 15 | 7 | 6 | 2 | 4 | 3 | 5 | 2 | 1 | 0 | 2 | 1 | 1 | 4 | 3 | 1 | 1 | 4 | 2 | 0 | 2 | 0 | 1 |
| HOUSE - NEW INCLUDES UPTO 3 UNITS | 14 | 36 | 33 | 36 | 27 | 122 | 19 | 22 | 47 | 27 | 31 | 31 | 30 | 13 | 9 | 9 | 11 | 84 | 17 | 8 | 13 | 11 | 22 | 21 | 4 | 9 |
| HVAC | 0 | 0 | 0 | 0 | 0 | 1 | 0 | 0 | 0 | 0 | 0 | 0 | 0 | 0 | 0 | 0 | 0 | 0 | 0 | 0 | 0 | 0 | 0 | 0 | 0 | 0 |
| INDUSTRIAL OCCUPANCY - ALTERATION | 0 | 0 | 0 | 0 | 0 | 0 | 0 | 0 | 0 | 0 | 0 | 0 | 0 | 2 | 0 | 1 | 0 | 0 | 1 | 0 | 0 | 1 | 1 | 4 | 0 | 0 |
| INDUSTRIAL OCCUPANCY - NEW & ADDITION | 0 | 0 | 0 | 0 | 0 | 0 | 0 | 0 | 0 | 0 | 0 | 0 | 0 | 0 | 0 | 0 | 0 | 0 | 0 | 0 | 1 | 0 | 0 | 0 | 0 | 0 |
| INSTITUTIONAL/GOV'T - ALTERATION | 0 | 0 | 0 | 0 | 0 | 1 | 0 | 0 | 0 | 0 | 0 | 1 | 0 | 0 | 0 | 1 | 0 | 0 | 0 | 0 | 0 | 1 | 0 | 0 | 0 | 0 |
| INSTITUTIONAL/GOV'T - NEW & ADDITION | 0 | 0 | 0 | 0 | 1 | 0 | 0 | 0 | 0 | 0 | 1 | 0 | 0 | 0 | 0 | 0 | 0 | 0 | 0 | 0 | 0 | 1 | 0 | 0 | 0 | 0 |
| MULTI RESIDENTIAL - ALTERATIONS | 0 | 0 | 0 | 0 | 0 | 0 | 0 | 0 | 0 | 0 | 0 | 0 | 1 | 0 | 0 | 0 | 1 | 0 | 0 | 0 | 0 | 0 | 0 | 0 | 1 | 0 |
| PLUMBING | 0 | 0 | 0 | 2 | 0 | 0 | 1 | 1 | 2 | 3 | 1 | 1 | 0 | 0 | 0 | 0 | 1 | 0 | 0 | 2 | 3 | 0 | 0 | 0 | 0 | 0 |
| SEPTIC SYSTEM | 4 | 2 | 4 | 4 | 3 | 2 | 2 | 4 | 5 | 2 | 4 | 2 | 0 | 2 | 2 | 2 | 3 | 6 | 1 | 3 | 3 | 4 | 7 | 1 | 7 | 3 |
| SIGN / ATTACHMENT | 0 | 0 | 0 | 0 | 0 | 0 | 0 | 1 | 0 | 0 | 1 | 1 | 1 | 0 | 0 | 2 | 1 | 0 | 0 | 2 | 0 | 2 | 2 | 0 | 0 | 0 |
| SOLID FUEL BURNING FIREPLACE/WOODSTOVE | 0 | 0 | 0 | 0 | 0 | 0 | 0 | 0 | 1 | 0 | 0 | 0 | 0 | 0 | 0 | 0 | 0 | 0 | 0 | 0 | 0 | 0 | 0 | 0 | 0 | 0 |
| TEMPORARY BUILDING | 0 | 0 | 1 | 0 | 1 | 2 | 0 | 1 | 2 | 0 | 0 | 0 | 0 | 0 | 0 | 0 | 0 | 2 | 1 | 2 | 1 | 0 | 0 | 0 | 0 | 0 |
| | 34 | 53 | 55 | 70 | 55 | 151 | 34 | 44 | 76 | 49 | 49 | 46 | 36 | 27 | 20 | 29 | 31 | 111 | 28 | 37 | 34 | 43 | 47 | 41 | 49 | 22 |

Town of Georgina

Monthly Report for Building Permits Issued in February, 2025

DEMOLITION

| Number | Issue Date | Roll Number | Location | Project Purpose | Project Value | Total |
|--------|------------------|---------------|-----------------|--|---------------|----------|
| 250049 | February 7, 2025 | 13129400.0000 | 818 ROCKAWAY RD | TO DEMOLISH EXISTING HOUSE & SHED (DEMOLITION TO TAKE PLACE OCTOBER,NOVEMBER 2025) | \$15,000.00 | \$297.00 |

HOUSE - ACCESSORY BUILDING

| Number | Issue Date | Roll Number | Location | Project Purpose | Project Value | Total |
|--------|-------------------|---------------|------------------|---|---------------|----------|
| 241184 | February 5, 2025 | 03071100.0000 | 25900 HIGHWAY 48 | ACCESSORY STRUCTURE (DETACHED 24'X36' STORAGE) **ON SEPTIC SYSTEM** | \$35,000.00 | \$570.24 |
| 241167 | February 20, 2025 | 12268000.0000 | 1024 LAKE DR N | NEW DETACHED GARAGE WITH 6 FOOT HIGH STORAGE LOFT | \$90,000.00 | \$185.00 |

HOUSE - ALTERATIONS AND ADDITIONS

| Number | Issue Date | Roll Number | Location | Project Purpose | Project Value | Total |
|--------|-------------------|---------------|-------------------|--|---------------|------------|
| 250002 | February 5, 2025 | 14658256.0000 | 74 BAMBI CRES | LOAD BEARING WALL REMOVAL | \$5,000.00 | \$180.00 |
| 241274 | February 18, 2025 | 09679800.0000 | 274 HILLCREST RD | ADDITION | \$100,000.00 | \$1,960.44 |
| 250059 | February 20, 2025 | 13105100.0000 | 787 WILLOWVIEW RD | REPAIR FIRE DAMAGE | \$100,000.00 | \$1,795.95 |
| 240096 | February 21, 2025 | 03441400.0000 | 78 ROSE ST | NEW PROPOSED TWO CAR ATTACHED GARAGE, FRONT PORCH AND MUDROOM | \$150,000.00 | \$1,067.57 |
| 241122 | February 21, 2025 | 03539600.0000 | 281 HEDGE RD | SECOND FLOOR (ABOVE GARAGE) ADDITION WITH BALCONY, INTERIOR RENOVATION, WITH DECK & ROOF STRUCTURE. *PART 8* | \$150,000.00 | \$1,833.84 |
| 250043 | February 24, 2025 | 14320700.0000 | 303 GLENWOODS AVE | LEGALIZE BASEMENT ACCESSORY APARTMENT | \$40,000.00 | \$1,327.95 |
| 250018 | February 26, 2025 | 13935071.0000 | 47 BRAMSEY ST | BASEMENT ACCESSORY APARTMENT,SIDE ENTRANCE, ENLARGING SIDE WINDOWS. | \$20,000.00 | \$1,649.49 |

HOUSE - DECK

| Number | Issue Date | Roll Number | Location | Project Purpose | Project Value | Total |
|--------|-------------------|---------------|--------------|-------------------|---------------|----------|
| 241237 | February 12, 2025 | 09271350.0000 | 3 CONNELL DR | REAR 12'X22' DECK | \$15,000.00 | \$185.00 |

HOUSE - NEW INCLUDES UPTO 3 UNITS

| Number | Issue Date | Roll Number | Location | Project Purpose | Project Value | Total |
|--------|-------------------|---------------|----------------------|--|---------------|------------|
| 241188 | February 12, 2025 | 02354800.0000 | 9269 SNODDON RD | NEW SFD,1 UNIT,LOT17, DECK & ROOF STRUCTURE UNFINISHED BASEMENT *PART 8* | \$500,000.00 | \$5,280.88 |
| 241159 | February 21, 2025 | 09291200.0000 | 270 SHORECREST RD | TWO STOREY SINGLE UNIT DWELLING, WITH DECKS AND BALCONY, NO BASEMENT(SLAB ON GRADE) | \$750,000.00 | \$5,692.15 |
| 241168 | February 21, 2025 | 14277736.0000 | 9 CECIL SAUNDERS DR | NEW SFD 1-UNIT LOT 231 MODEL MCSL 50-3 ELEVATION A (CM221341) SIDE ENTRY UNFINISHED BASEMENT | \$673,030.00 | \$7,241.98 |
| 241169 | February 21, 2025 | 14277749.0000 | 61 HITCHING POST AVE | NEW SFD 1-UNIT LOT 244 MODEL MCSL 45 KINGSLEY-6 ELEVATION C (CM221337) UNFINISHED BASEMENT | \$608,292.00 | \$6,577.20 |
| 241181 | February 21, 2025 | 14277696.0000 | 30 FATHER MUCKLE AVE | NEW SFD 1-UNIT LOT 191 MODEL MCSL36-3 ELEVATION A CORNER (CM241173) SIDE DOOR UNFINISHED BASEMENT | \$500,256.00 | \$4,672.08 |
| 241242 | February 21, 2025 | 14277710.0000 | 66 LORRAIN HAND CRES | NEW SFD 1-UNIT LOT 205 MODEL 50-4 BALSAM ELEVATON C REVERSED (CM 241230) UNFINISHED BASEMENT | \$659,367.00 | \$6,343.68 |

| 250038 | February 21, 2025 | 14277746.0000 | 67 HITCHING POST | NEW SFD 1-UNIT LOT 241 MODEL MCSL 45-6 KINGSLEY ELEVATION A (CM 221337) UNFINISHED BASEMENT | \$606,430.00 | \$6,711.44 |
|--------|-------------------|---------------|------------------|---|--------------|------------|
| 240406 | February 24, 2025 | 09447000.0000 | 163 BEACH RD | NEW SFD 1-UNIT | \$800,000.00 | \$9,410.76 |
| 211013 | February 26, 2025 | 03422000.0000 | 73 DOROTHY AVE | ADDITION WITH COVERED PORCH, DECK RAISE HOUSE FINISH BASEMENT *Part 8* | \$150,000.00 | \$3,541.00 |

SEPTIC SYSTEM

| Number | Issue Date | Roll Number | Location | Project Purpose | Project Value | Total |
|--------|-------------------|---------------|-----------------|--------------------------------------|---------------|------------|
| 241189 | February 12, 2025 | 02354800.0000 | 9269 SNODDON RD | NEW SEPTIC SYSTEM | \$25,000.00 | \$1,523.00 |
| 250033 | February 19, 2025 | 04255100.0000 | 41 LAKESHORE RD | NEW SEPTIC SYSTEM | \$55,000.00 | \$1,552.00 |
| 241125 | February 21, 2025 | 03539600.0000 | 281 HEDGE RD | NEW SEPTIC SYSTEM (ELJEN GFS SYSTEM) | \$50,000.00 | \$1,523.00 |